COMPREHENSIVE CARE RETIREMENT VILLAGE - DONALD STREET, KARORI, WELLINGTON

RCT A	ASSESSMEN [®]	T SHEET LIST			RCT ASSESSMENT SHEET LIST		T SHEET LIST			
RC Versi	on Project Issue	Sheet Number	Block Number	Sheet Name	RC Versio	n Project Issue	Sheet Number	Block Number	Sheet Name	
RCA01	ASSESSMENT	A0-00	S01	COVER PAGE	RCA55	ASSESSMENT	A0-S38	S01	PROPOSED SITE SOLAR STUDIES 1130 22 JUNE	
RCA02	ASSESSMENT	A0-01	S01	CONTENTS PAGE	RCA56	ASSESSMENT	A0-S39	S01	PROPOSED SITE SOLAR STUDIES 1145 22 JUNE	
RCA03	ASSESSMENT	A0-02	S01	LOCATION PLAN	RCA57	ASSESSMENT	A0-S40	S01	PROPOSED SITE SOLAR STUDIES 1200 22 JUNE	
RCA04	ASSESSMENT	A0-11	S01	EXISTING SITE PLAN WITH AERIAL	RCA58	ASSESSMENT	A0-S41	S01	PROPOSED SITE SOLAR STUDIES 1215 22 JUNE	
RCA05	ASSESSMENT	A0-12	S01	BUILDING REMOVAL PLAN	RCA59	ASSESSMENT	A0-S42	S01	PROPOSED SITE SOLAR STUDIES 1230 22 JUNE	
RCA06	ASSESSMENT	A0-20	S01	CIRCULATION WAY FINDING	RCA60	ASSESSMENT	A0-S43	S01	PROPOSED SITE SOLAR STUDIES 1245 22 JUNE	
RCA07	ASSESSMENT	A0-30	S01	EXISTING IMPERVIOUS AREA	RCA61	ASSESSMENT	A0-S44	S01	PROPOSED SITE SOLAR STUDIES 1300 22 JUNE	
RCA08	ASSESSMENT	A0-31	S01	PROPOSED IMPERVIOUS AREA	RCA62	ASSESSMENT	A0-S45	S01	PROPOSED SITE SOLAR STUDIES 1315 22 JUNE	
RCA09	ASSESSMENT	A0-40	S01	EXISTING BUILDING HEIGHTS 3D	RCA63	ASSESSMENT	A0-S46	S01	PROPOSED SITE SOLAR STUDIES 1330 22 JUNE	
RCA10	ASSESSMENT	A0-41	S01	PROPOSED BUILDING HEIGHTS 3D	RCA64	ASSESSMENT	A0-S47	S01	PROPOSED SITE SOLAR STUDIES 1345 22 JUNE	
RCA11	ASSESSMENT	A0-42	S01	PROPOSED BUILDING HEIGHTS PLAN	RCA65	ASSESSMENT	A0-S48	S01	PROPOSED SITE SOLAR STUDIES 1400 22 JUNE	
RCA12	ASSESSMENT	A0-50	S01	3D HEIGHT IN RELATION TO BOUNDARY (HIRB)	RCA66	ASSESSMENT	A0-S49	S01	PROPOSED SITE SOLAR STUDIES 1415 22 JUNE	
RCA13	ASSESSMENT	A0-51	S01	SITE PLAN - CROSS SECTIONS	RCA67	ASSESSMENT	A0-S50	S01	PROPOSED SITE SOLAR STUDIES 1430 22 JUNE	
RCA14	ASSESSMENT	A0-52	S01	SITE - CROSS SECTIONS	RCA68	ASSESSMENT	A0-S51	S01	PROPOSED SITE SOLAR STUDIES 1445 22 JUNE	
RCA15	ASSESSMENT	A0-53	S01	SITE - CROSS SECTIONS	RCA69	ASSESSMENT	A0-S52	S01	PROPOSED SITE SOLAR STUDIES 1500 22 JUNE	
RCA16	ASSESSMENT	A0-54	S01	SITE - CROSS SECTIONS	RCA70	ASSESSMENT	A0-S53	S01	PROPOSED SITE SOLAR STUDIES 1515 22 JUNE	
RCA17	ASSESSMENT	A0-55	S01	SITE - CROSS SECTIONS	RCA71	ASSESSMENT	A0-S54	S01	PROPOSED SITE SOLAR STUDIES 1530 22 JUNE	
RCA18	ASSESSMENT	A0-S01	S01	PROPOSED SITE SOLAR STUDIES 0700 22 DECEMBER	RCA72	ASSESSMENT	A0-S55	S01	PROPOSED SITE SOLAR STUDIES 1545 22 JUNE	
RCA19	ASSESSMENT	A0-S02	S01	PROPOSED SITE SOLAR STUDIES 0715 22 DECEMBER	RCA73	ASSESSMENT	A0-S56	S01	PROPOSED SITE SOLAR STUDIES 1600 22 JUNE	
RCA20	ASSESSMENT	A0-S03	S01	PROPOSED SITE SOLAR STUDIES 0730 22 DECEMBER	RCA74	ASSESSMENT	A0-S57	S01	PROPOSED SITE SOLAR STUDIES 1615 22 JUNE	
RCA21	ASSESSMENT	A0-S04	S01	PROPOSED SITE SOLAR STUDIES 0745 22 DECEMBER	RCA75	ASSESSMENT	A0-S58	S01	PROPOSED SITE SOLAR STUDIES 1630 22 JUNE	
RCA22	ASSESSMENT	A0-S05	S01	PROPOSED SITE SOLAR STUDIES 0800 22 DECEMBER	RCA76	ASSESSMENT	A0-S59	S01	PROPOSED SITE SOLAR STUDIES 0800 23 SEPTEMBER	
RCA23	ASSESSMENT	A0-S06	S01	PROPOSED SITE SOLAR STUDIES 0815 22 DECEMBER	RCA77	ASSESSMENT	A0-S60	S01	PROPOSED SITE SOLAR STUDIES 0815 23 SEPTEMBER	
RCA24	ASSESSMENT	A0-S07	S01	PROPOSED SITE SOLAR STUDIES 0830 22 DECEMBER	RCA78	ASSESSMENT	A0-S61	S01	PROPOSED SITE SOLAR STUDIES 0830 23 SEPTEMBER	
RCA25	ASSESSMENT	A0-S08	S01	PROPOSED SITE SOLAR STUDIES 0845 22 DECEMBER	RCA79	ASSESSMENT	A0-S62	S01	PROPOSED SITE SOLAR STUDIES 0845 23 SEPTEMBER	
RCA26	ASSESSMENT	A0-S09	S01	PROPOSED SITE SOLAR STUDIES 0900 22 DECEMBER	RCA80	ASSESSMENT	A0-S63	S01	PROPOSED SITE SOLAR STUDIES 0900 23 SEPTEMBER	
RCA27	ASSESSMENT	A0-S10	S01	PROPOSED SITE SOLAR STUDIES 0915 22 DECEMBER	RCA81	ASSESSMENT	A0-S64	S01	PROPOSED SITE SOLAR STUDIES 0915 23 SEPTEMBER	
RCA28	ASSESSMENT	A0-S11	S01	PROPOSED SITE SOLAR STUDIES 0930 22 DECEMBER	RCA82	ASSESSMENT	A0-S65	S01	PROPOSED SITE SOLAR STUDIES 0930 23 SEPTEMBER	
RCA29	ASSESSMENT	A0-S12	S01	PROPOSED SITE SOLAR STUDIES 0945 22 DECEMBER	RCA83	ASSESSMENT	A0-S66	S01	PROPOSED SITE SOLAR STUDIES 0945 23 SEPTEMBER	
RCA30	ASSESSMENT	A0-S13	S01	PROPOSED SITE SOLAR STUDIES 1000 22 DECEMBER	RCA84	ASSESSMENT	A0-S67	S01	PROPOSED SITE SOLAR STUDIES 1000 23 SEPTEMBER	
RCA31	ASSESSMENT	A0-S14	S01	PROPOSED SITE SOLAR STUDIES 1200 22 DECEMBER	RCA85	ASSESSMENT	A0-S68	S01	PROPOSED SITE SOLAR STUDIES 1200 23 SEPTEMBER	
RCA32	ASSESSMENT	A0-S15	S01	PROPOSED SITE SOLAR STUDIES 1500 22 DECEMBER	RCA86	ASSESSMENT	A0-S69	S01	PROPOSED SITE SOLAR STUDIES 1500 23 SEPTEMBER	
RCA33	ASSESSMENT	A0-S16	S01	PROPOSED SITE SOLAR STUDIES 1700 22 DECEMBER	RCA87	ASSESSMENT	A0-S70	S01	PROPOSED SITE SOLAR STUDIES 1515 23 SEPTEMBER	
RCA34	ASSESSMENT	A0-S17	S01	PROPOSED SITE SOLAR STUDIES 1800 22 DECEMBER	RCA88	ASSESSMENT	A0-S71	S01	PROPOSED SITE SOLAR STUDIES 1530 23 SEPTEMBER	
RCA35	ASSESSMENT	A0-S18	S01	PROPOSED SITE SOLAR STUDIES 1815 22 DECEMBER	RCA89	ASSESSMENT	A0-S72	S01	PROPOSED SITE SOLAR STUDIES 1545 23 SEPTEMBER	
RCA36	ASSESSMENT	A0-S19	S01	PROPOSED SITE SOLAR STUDIES 1830 22 DECEMBER	RCA90	ASSESSMENT	A0-S73	S01	PROPOSED SITE SOLAR STUDIES 1600 23 SEPTEMBER	
RCA37	ASSESSMENT	A0-S20	S01	PROPOSED SITE SOLAR STUDIES 1845 22 DECEMBER	RCA91	ASSESSMENT	A0-S74	S01	PROPOSED SITE SOLAR STUDIES 1615 23 SEPTEMBER	
RCA38	ASSESSMENT	A0-S21	S01	PROPOSED SITE SOLAR STUDIES 1900 22 DECEMBER	RCA92	ASSESSMENT	A0-S75	S01	PROPOSED SITE SOLAR STUDIES 1630 23 SEPTEMBER	
RCA39	ASSESSMENT	A0-S22	S01	PROPOSED SITE SOLAR STUDIES 1915 22 DECEMBER	RCA93	ASSESSMENT	A0-S76	S01	PROPOSED SITE SOLAR STUDIES 1645 23 SEPTEMBER	
RCA40	ASSESSMENT	A0-S23	S01	PROPOSED SITE SOLAR STUDIES 1930 22 DECEMBER	RCA94	ASSESSMENT	A0-S77	S01	PROPOSED SITE SOLAR STUDIES 1700 23 SEPTEMBER	
RCA41	ASSESSMENT	A0-S24	S01	PROPOSED SITE SOLAR STUDIES 1945 22 DECEMBER	RCA95	ASSESSMENT	A0-S78	S01	PROPOSED SITE SOLAR STUDIES 1715 23 SEPTEMBER	
RCA42	ASSESSMENT	A0-S25	S01	PROPOSED SITE SOLAR STUDIES 2000 22 DECEMBER	RCA96	ASSESSMENT	A0-S79	S01	PROPOSED SITE SOLAR STUDIES 1730 23 SEPTEMBER	
RCA43	ASSESSMENT	A0-S26	S01	PROPOSED SITE SOLAR STUDIES 0830 22 JUNE	RCA97	ASSESSMENT	A0-S80	S01	PROPOSED SITE SOLAR STUDIES 1745 23 SEPTEMBER	
RCA44	ASSESSMENT	A0-S27	S01	PROPOSED SITE SOLAR STUDIES 0845 22 JUNE	RCA98	ASSESSMENT	A0-S81	S01	PROPOSED SITE SOLAR STUDIES 1800 23 SEPTEMBER	
RCA45	ASSESSMENT	A0-S28	S01	PROPOSED SITE SOLAR STUDIES 0900 22 JUNE		ASSESSMENT	L0-010	S01	LANDSCAPING PLAN	
RCA46	ASSESSMENT	A0-S29	S01	PROPOSED SITE SOLAR STUDIES 0915 22 JUNE		ASSESSMENT	L0-020	S01	LANDSCAPING PLAN	
RCA47	ASSESSMENT	A0-S30	S01	PROPOSED SITE SOLAR STUDIES 0930 22 JUNE		ASSESSMENT	L0-030	S01	LANDSCAPING PLAN	
RCA48	ASSESSMENT	A0-S31	S01	PROPOSED SITE SOLAR STUDIES 0945 22 JUNE		ASSESSMENT	L0-040	S01	LANDSCAPING PLAN	
RCA49	ASSESSMENT	A0-S32	S01	PROPOSED SITE SOLAR STUDIES 1000 22 JUNE		ASSESSMENT	S0-010	S01	TOPOGRAPHICAL SITE PLAN SHEET 1 OF 3	
RCA50	ASSESSMENT	A0-S33	S01	PROPOSED SITE SOLAR STUDIES 1015 22 JUNE		ASSESSMENT	S0-020	S01	TOPOGRAPHICAL SITE PLAN SHEET 2 OF 3	
RCA51	ASSESSMENT	A0-533	S01	PROPOSED SITE SOLAR STUDIES 1030 22 JUNE		ASSESSMENT	S0-030	S01	TOPOGRAPHICAL SITE PLAN SHEET 3 OF 3	
RCA51	ASSESSMENT	A0-S35	S01	PROPOSED SITE SOLAR STUDIES 1030 22 JUNE		ASSESSMENT	S0-040	S01	TOPOGRAPHICAL SITE PLAN OVERALL	
RCA53	ASSESSMENT	A0-535	S01	PROPOSED SITE SOLAR STUDIES 1043 22 JUNE	RCA99	ASSESSMENT	A0-400	S01	DONALD TO CAMPBELL STREET PATH	
RCA53	ASSESSMENT	A0-S37	S01	PROPOSED SITE SOLAR STUDIES 1110 22 JUNE	RCA33	ASSESSMENT	A0-401	S01	TRANSFORMER SCREEN	
10			501	. NO. COLD SITE SOLAR STODIES 1115 22 JUNE	NCALOO	AMENDMENTS:		LOCATION:	BLOCK NO.:	
6	RVMA	N COM	IPRFHFNSI	VE CARE RETIREMENT VII I A	GF -	AMENDMENTS:			BLOCK NO.:	



COMPREHENSIVE CARE RETIREMENT VILLAGE -DONALD STREET, KARORI, WELLINGTON

DONALD STREET, KARORI, WELLINGTON DRAWING TITLE: CONTENTS PAGE

S01 AMENDMENT: 042 STAGE NO.: _ S01 _ ..A0-01 _ A PDF NAME: SCALE: DRAWING NO.: DRAWING STATUS:

92 RUSSLEY ROAD, CHRISTCHURCH, NEW ZEALAND PH: 64 - 3 - 366 4069

RCA02

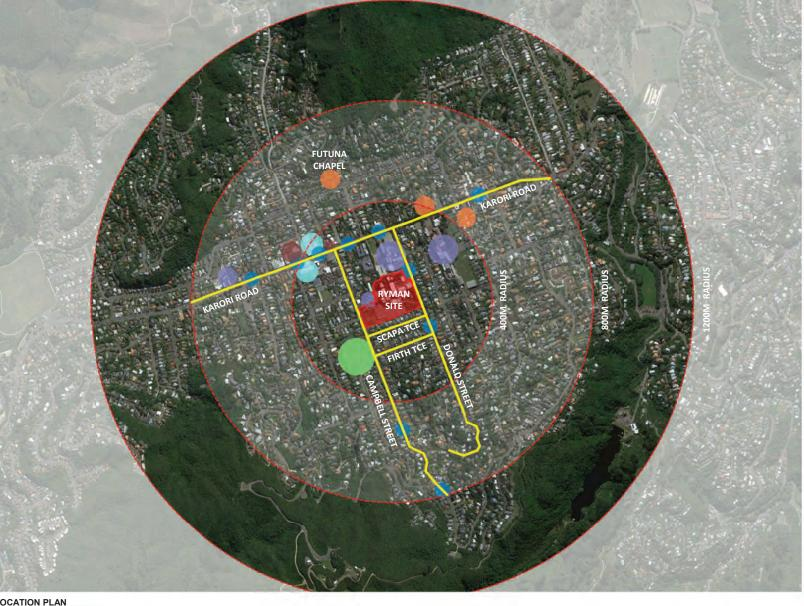
SIGNIFICANT ROADS

BUS STOPS

EDUCATION/SCHOOLS

CHURCH/PLACE OF WORSHIP

PARK/RECREATION



LOCATION PLAN



COMPREHENSIVE CARE RETIREMENT VILLAGE -DONALD STREET, KARORI, WELLINGTON

DONALD STREET, KARORI, WELLINGTON

DRAWING TITLE:

LOCATION PLAN

S01 AMENDMENT: 042 STAGE NO.: SCALE: As indicated DRAWING NO.:

DRAWING STATUS: RCA03



SITE INFORMATION

ITE AREA: 3.056ha (30,563m²)

SITE ADDRESS: 26 DONALD STREET, KARORI, WELLINGTON & 37 CAMPBELL ST, KARORI

LEGAL DESCRIPTION: SECTION 1 SURVEY OFFICE PLAN 28414
SECTION 2 SURVEY OFFICE PLAN 515832
COT's 790147, 812554, NA22A/355

LEGAL BOUNDARIES

FIRE EXI



EXISTING SITE PLAN WITH AERIAL

A1 sheet scale = 1:500
A3 sheet scale is thown above



COMPREHENSIVE CARE RETIREMENT VILLAGE - DONALD STREET, KARORI, WELLINGTON

AMENDMENTS:

A JULY 2020 RESOURCE CONSENT ISSUE

LOCATION:

DONALD STREET, KARORI, WELLINGTON

DRAWING TITLE

EXISTING SITE PLAN WITH AERIAL

BLOCK NO.:	S01	AMENDME	NT:		Α
PROJECT NO	o.: 042	STAGE NO	.:	R	СТ
PDF NAME:	042	- RCT _	S01 _	A0-11	_ A
SCALE:	As indicated	DDAWING	NO ·		

RCA04



_____ LEGAL BOUN

EXISTING BUILDING WHICH HAVE BEEN



BUILDING REMOVAL PLAN
A1 sheet scale = 1:500
A3 sheet scale is twice scale shown above



COMPREHENSIVE CARE RETIREMENT VILLAGE - DONALD STREET, KARORI, WELLINGTON

AMENDMENTS:

A JULY 2020 RESOURCE CONSENT ISSUE

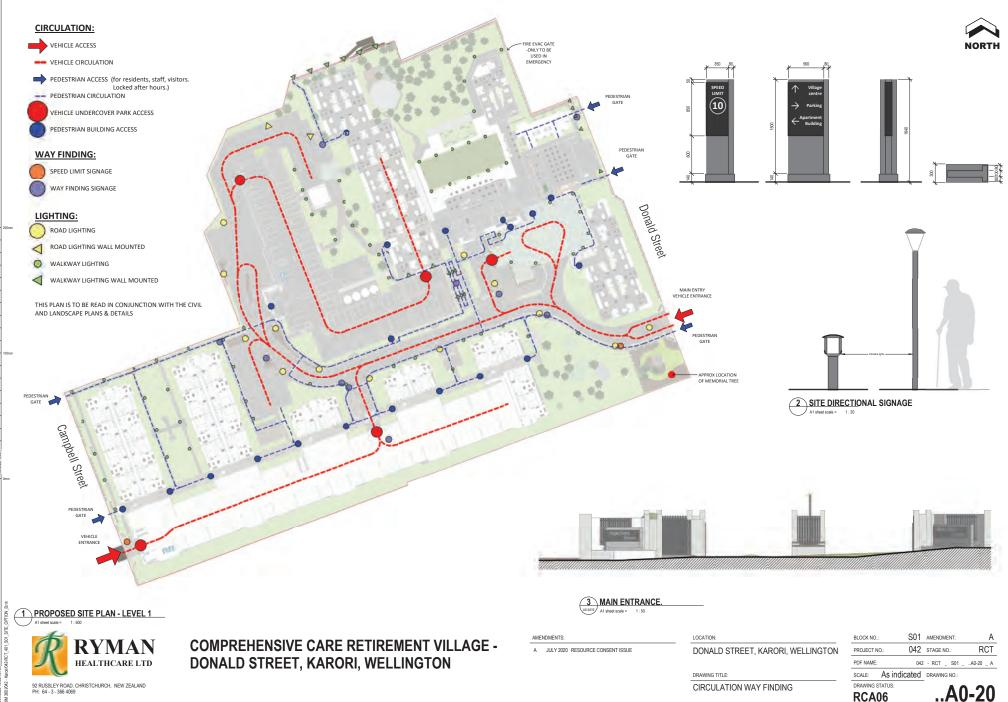
DONALD STREET, KARORI, WELLINGTON

DRAWING TITLE:

BUILDING REMOVAL PLAN

BLOCK NO.:	S01	AMENDN	IENT:		Α
PROJECT NO.:	042	STAGE N	10.:	R	СТ
PDF NAME:	042	- RCT	_ S01 _	A0-12	_ A
SCALE: As ind	icated	DRAWIN	G NO.:		
DRAWING STATUS:				· 4	

RCA05



SINZZOROM 10/30/12 MAI

EXISTING IMPERVIOUS AREAS:

BUILDING (REMOVED) 5,875.65m²

BUILDING RETAINED 1,187.01m²

HARDSTANDING AREA 11.327.32m²

TOTAL IMPERVIOUS AREA 18,389.98m²

SITE AREA 30,563m²

PERCENTAGE SITE COVERAGE 60.17%

THIS PLAN IS TO BE READ IN CONJUNCTION WITH THE CIVIL ENGINEERS PLANS & DETAILS

IMPERVIOUS AREA EXISTING

ame Are

Existing Building (To Be Removed) 5962.67 m²
Existing Building Retained 1187.01 m²
Hardstanding Area 11240.32 m²
Grand total 18390.00 m²



EXISTING IMPERVIOUS PLAN



COMPREHENSIVE CARE RETIREMENT VILLAGE - DONALD STREET, KARORI, WELLINGTON

AMENDMENTS:

A JULY 2020 RESOURCE CONSENT ISSUE

DCATION:

DONALD STREET, KARORI, WELLINGTON

DRAWING TITL

EXISTING IMPERVIOUS AREA

 BLOCK NO.:
 S01
 AMENDMENT:
 A

 PROJECT NO:
 042
 STAGE NO:
 RCT

 PDF NAME:
 042
 - RCT __S01 __ AO.30 _A

 SCALE:
 AS indicated DRAWING NO:

RCA07

30,563m²

PROPOSED BUILDING 13,313.27m² EXISTING BUILDING RETAINED 1,081.38m²

> HARDSTANDING AREA 7,196.76m² TOTAL IMPERVIOUS AREA 21,591.41m²

PERCENTAGE SITE COVERAGE 70.64%

THIS PLAN IS TO BE READ IN CONJUNCTION WITH THE CIVIL **ENGINEERS PLANS & DETAILS**

IMPERVIOUS AREA PROPOSED

---- SITE AREA

Existing Building Retained 1186.83 m² Hardstanding Area 7397.33 m² Proposed Building 13313.27 m² Grand total 21897.43 m²



PROPOSED IMPERVIOUS PLAN



COMPREHENSIVE CARE RETIREMENT VILLAGE -DONALD STREET, KARORI, WELLINGTON

AMENDMENTS:

A JULY 2020 RESOURCE CONSENT ISSUE

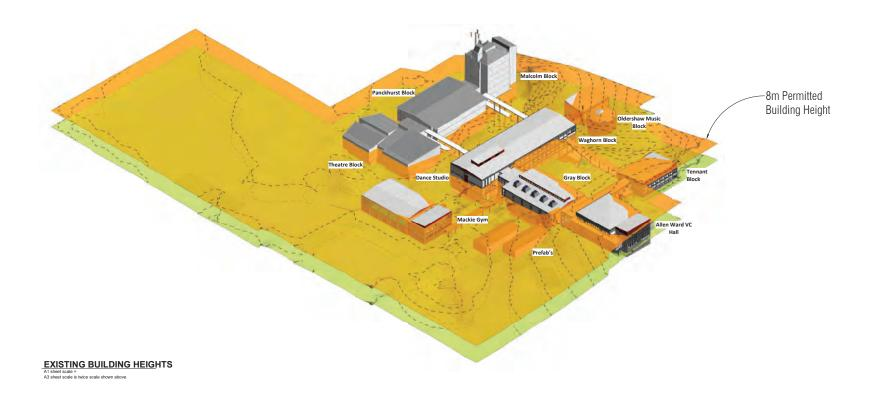
DONALD STREET, KARORI, WELLINGTON

PROPOSED IMPERVIOUS AREA

S01 AMENDMENT: BLOCK NO 042 STAGE NO.: RCT 042 - RCT _ S01 _ .A0-31 _ A SCALE: As indicated DRAWING NO.:

DRAWING STATUS: RCA08







COMPREHENSIVE CARE RETIREMENT VILLAGE - DONALD STREET, KARORI, WELLINGTON

AMENDMENTS:

ILILY 2020 DESCHIPCE CONSENT ISSUE

DONALD STREET, KARORI, WELLINGTON

EXISTING BUILDING HEIGHTS 3D

BLOCK NO.:	S01	AMENDMENT:	Α
PROJECT NO.:	042	STAGE NO.:	RCT
PDF NAME:	042	- RCT _ S01 _	.A0-40 _ A
SCALE:	1:10	DRAWING NO.:	

DRAWING STATUS:





COMPREHENSIVE CARE RETIREMENT VILLAGE - DONALD STREET, KARORI, WELLINGTON

AMENDMENTS:

A JULY 2020 RESOURCE CONSENT ISSUE

	BLOCK NO.:	SI	01	AMENDMEN	Π:	
STREET, KARORI, WELLINGTON	PROJECT N	0.: 04	42	STAGE NO.:		R
	PDF NAME:		042	- RCT _	S01	.A0-41
F·	SCALE:	As indicate	ha	DDAWING N	in -	

DRAWING TITLE:

PROPOSED BLIII DIN

LOCATION:

DONALD

PROPOSED BUILDING HEIGHTS 3D

DRAWING STATUS:

..A0-41

DRIVENSO 10-45 TO AM



SCALE: As indicated DRAWING NO.:

..A0-42

DRAWING STATUS:

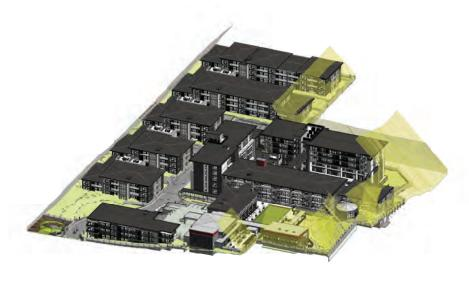
RCA11

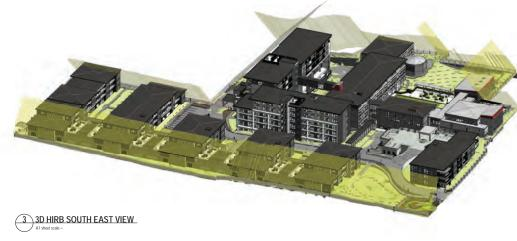
PROPOSED BUILDING HEIGHTS

PLAN

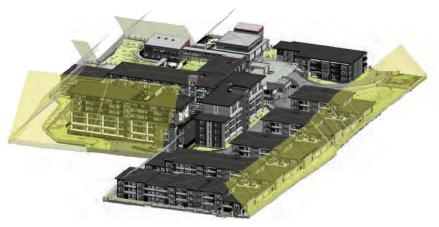
1407000000000001

92 RUSSLEY ROAD, CHRISTCHURCH, NEW ZEALAND PH: 64 - 3 - 366 4069

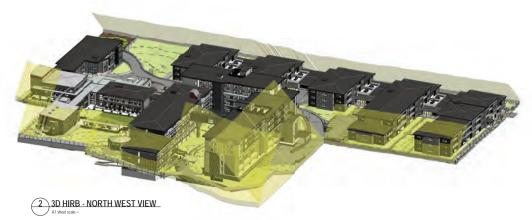




1 3D HIRB - NORTH EAST VIEW
At sheet scale =



4 3D HIRB - SOUTH WEST VIEW
At sheet scale =





COMPREHENSIVE CARE RETIREMENT VILLAGE - DONALD STREET, KARORI, WELLINGTON

AMENDMENTS:

A HILLY 2020 DESCRIBE CONSENT ISSUE

OCATION:

DONALD STREET, KARORI, WELLINGTON

DRAWING TITI

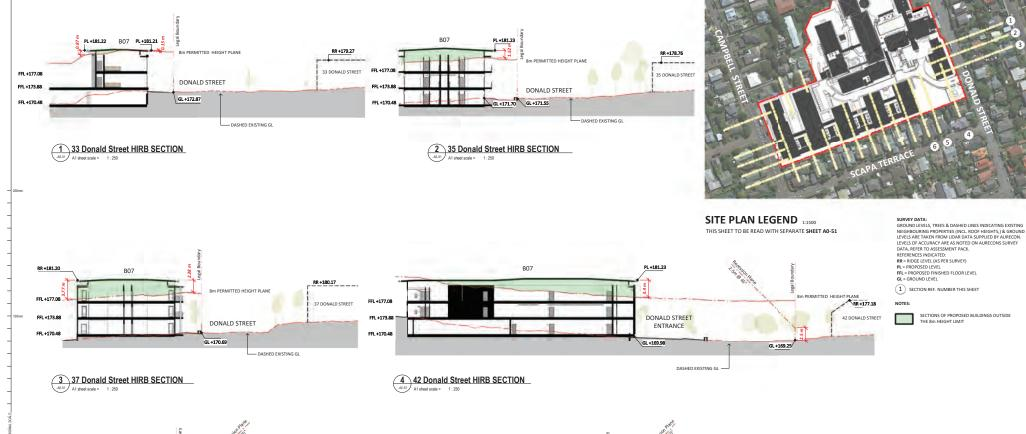
3D HEIGHT IN RELATION TO BOUNDARY (HIRB)

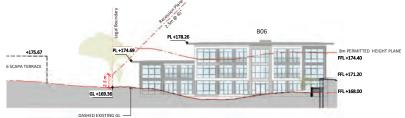
NOTE: PLEASE REFER TO SEPERATE SITE CROSS SECTION SHEETS FOR HEIGHT IN RELATION TO BOUNDARY (HIRB)

RCA12



RCA13





6 8 Scapa Terrace HIRB SECTION

8m PERMITTED HEIGHT PLANE



5 6 Scapa Terrace HIRB SECTION

COMPREHENSIVE CARE RETIREMENT VILLAGE - DONALD STREET, KARORI, WELLINGTON

AMENDMENTS:

PL+174.69

DONALD STREET, KARORI, WELLINGTON
DRAWING TITLE:

B06

FFL+171.20

PL+178.26

SITE - CROSS SECTIONS

BLOCK NO: S01 AMENDMENT: A

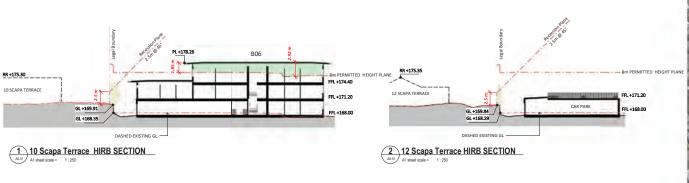
PROJECT NO: 042 STAGE NO: RCT

PDF NAME: 042 - RCT _ S01 _ LA0-S2 _ A

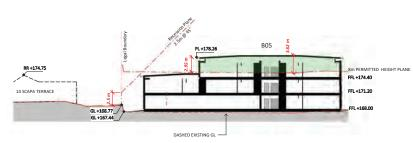
SCALE: AS indicated DRAWING NO:

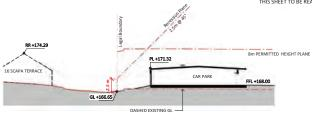
DRAWING STATUS:

RCA14 ...A0-52









THIS SHEET TO BE READ WITH SEPARATE SHEET A0-51

SITE PLAN LEGEND 1:1500

SURVEY DATA:
GROUND LEVELS, TREES & DASHED LINES INDICATING EXISTING
NEIGHBOURING PROPERTIES (INCL. ROOF HEIGHTS,.) & GROUND
LEVELS ARE TAKEN FROM LIDAR DATA SUPPLIED BY AURECON. LEVELS OF ACCURACY ARE AS NOTED ON AURECONS SURVEY DATA, REFER TO ASSESSMENT PACK.
REFERENCES INDICATED:
RR = RIDGE LEVEL (AS PER SURVEY)

PL = PROPOSED LEVEL FFL = PROPOSED FINISHED FLOOR LEVEL
GL = GROUND LEVEL

1 SECTION REF. NUMBER THIS SHEET

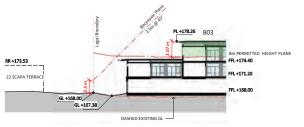
NOTES:

SECTIONS OF PROPOSED BUILDINGS OUTSIDE



4 16 Scapa Terrace HIRB SECTION





7 22 Scapa Terrace HIRB SECTION

5 18 Scapa Terrace HIRB SECTION

A1 sheet scale = 1:250

6 20 Scapa Terrace HIRB SECTION



COMPREHENSIVE CARE RETIREMENT VILLAGE -

AMENDMENTS

DONALD STREET, KARORI, WELLINGTON

042 - RCT _ S01 _ SCALE: As indicated DRAWING NO .: DRAWING TITLE:

DRAWING STATUS: RCA15

BLOCK NO

..A0-53

RCT

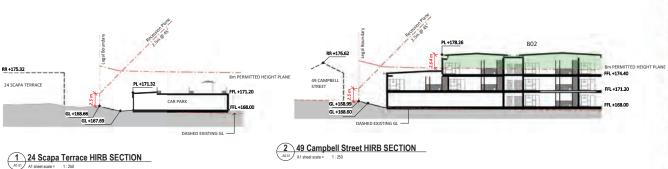
S01 AMENDMENT:

042 STAGE NO.:


DONALD STREET, KARORI, WELLINGTON

SITE - CROSS SECTIONS

92 RUSSLEY ROAD, CHRISTCHURCH, NEW ZEALAND PH: 64 - 3 - 366 4069









SURVEY DATA: SURVEY DATA:

GROUND LEVELS, TREES & DASHED LINES INDICATING EXISTING
NEIGHBOURING PROPERTIES (INCL. ROOF HEIGHTS.) & GROUND
LEVELS ARE TAKEN FROM LIDAR DATA SUPPLIED BY AURECON.
LEVELS OF ACCURACY ARE AS NOTEO ON AURECONS SURVEY
DATA, REFER TO ASSESSMENT PACK.

DATA, REFER TO ASSESSMENT PACK.
REFERENCES INDICATES:
RR = RIDGE LEVEL (AS PER SURVEY)
PL = PROPOSED EVEL
FL = PROPOSED FINISHED FLOOR LEVEL
GL = GROUND LEVEL

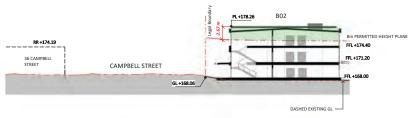
1 SECTION REF. NUMBER THIS SHEET

SECTIONS OF PROPOSED BUILDINGS OUTSIDE THE 8m HEIGHT LIMIT

3 42 Campbell Street HIRB SECTION

4 40 Campbell Street HIRB SECTION





5 38 Campbell Street HIRB SECTION

6 36 Campbell Street HIRB SECTION



COMPREHENSIVE CARE RETIREMENT VILLAGE -DONALD STREET, KARORI, WELLINGTON

AMENDMENTS:

DONALD STREET, KARORI, WELLINGTON

SITE PLAN LEGEND 1:1500

DRAWING TITLE: SITE - CROSS SECTIONS

S01 AMENDMENT: BLOCK NO 042 STAGE NO.: RCT 042 - RCT _ S01 _ As indicated DRAWING NO.: SCALE:

DRAWING STATUS: RCA16

..A0-54

92 RUSSLEY ROAD, CHRISTCHURCH, NEW ZEALAND PH: 64 - 3 - 366 4069

34 Campbell Street HIRB SECTION

SITE PLAN LEGEND 1:1500 THIS SHEET TO BE READ WITH SEPARATE SHEET A0-51

SURVEY DATA:
GROUND LEVELS, TREES & DASHED LINES INDICATING ENSISTING
NEIGHBOURING PROPERTIES (INCL. ROOF HEIGHTS,) & GROUND
LEVELS ARE TAKEN FROM LIDAR DATA SUPPLIED BY AURECON.
LEVELS OF ACCURACY ARE AS NOTED ON AURECONS SURVEY
DATA, REFER TO ASSESSMENT PACC.
REFERENCES MODICATED.
RM = RIDGE LEVEL (AS PER SURVEY)
FREE - PROPOSED SINNEHD FLOOR LEVEL
GL = GROUND LEVEL

 $\widehat{f 1}$ Section Ref. Number this sheet

SECTIONS OF PROPOSED BUILDINGS OUTSIDE THE 8m HEIGHT LIMIT







3 29 Campbell Street HIRB SECTION



COMPREHENSIVE CARE RETIREMENT VILLAGE -DONALD STREET, KARORI, WELLINGTON

AMENDMENTS

A JULY 2020 RESOURCE CONSENT ISSUE

DONALD STREET, KARORI, WELLINGTON

DRAWING TITLE:

SITE - CROSS SECTIONS

S01 AMENDMENT: BLOCK NO 042 STAGE NO.: RCT 042 - RCT _ S01 _ ..A0-55 _ A

SCALE: As indicated DRAWING NO .:

RCA17

DRAWING STATUS: ..A0-55



0700 22 DECEMBER



COMPREHENSIVE CARE RETIREMENT VILLAGE -DONALD STREET, KARORI, WELLINGTON

AMENDMENTS:

DONALD STREET, KARORI, WELLINGTON

PROPOSED SITE SOLAR STUDIES 0700 22 DECEMBER

BLOCK NO.:	S01	AMENDMENT:	Α
PROJECT NO.:	042	STAGE NO.:	RCT
PDF NAME:	042	- RCT _ S01	A0-S01 _ A
SCALE: 1:1000		DRAWING NO.:	
DRAWING STATUS:		4.0	004
RCA18		A0-	5 01

EXISTING BUILDING SHADING

PROPOSED BUILDING SHADING

SHADING FROM BUILDINGS BUILT TO RESIDENTIAL BUILDING STANDARDS



0715 22 DECEMBER



COMPREHENSIVE CARE RETIREMENT VILLAGE -DONALD STREET, KARORI, WELLINGTON

AMENDMENTS:

DONALD STREET, KARORI, WELLINGTON

PROPOSED SITE SOLAR STUDIES 0715 22 DECEMBER

BLOCK NO.:	S01	AMENDMENT:	Α
PROJECT NO.:	042	STAGE NO.:	RCT
PDF NAME:	042	- RCT _ S01	A0-S02 _ A
SCALE: 1:1000		DRAWING NO.:	
DRAWING STATUS:		4.0	000
RCA19		AU-	S02

PROPOSED BUILDING SHADING

SHADING FROM BUILDINGS BUILT TO RESIDENTIAL BUILDING STANDARDS



0730 22 DECEMBER



COMPREHENSIVE CARE RETIREMENT VILLAGE -DONALD STREET, KARORI, WELLINGTON

AMENDMENTS:

DONALD STREET, KARORI, WELLINGTON

PROPOSED SITE SOLAR STUDIES 0730 22 DECEMBER

BLOCK NO.:	S01	AMENDMENT:	Α
PROJECT NO.:	042	STAGE NO.:	RCT
PDF NAME:	042	- RCT _ S01	A0-S03 _ A
SCALE: 1:1000		DRAWING NO.:	
DRAWING STATUS:		4.0	000
RCA20		AU-	S03



0745 22 DECEMBER



COMPREHENSIVE CARE RETIREMENT VILLAGE -DONALD STREET, KARORI, WELLINGTON

AMENDMENTS:

DONALD STREET, KARORI, WELLINGTON

PROPOSED SITE SOLAR STUDIES 0745 22 DECEMBER

BLOCK NO.:	S01	AMENDMENT:	Α
PROJECT NO.:	042	STAGE NO.:	RCT
PDF NAME:	042	- RCT _ S01 _	A0-S04 _ A
SCALE: 1:1000		DRAWING NO.:	
DRAWING STATUS:		4.0	004
RCA21		.AU-	S04



0800 22 DECEMBER



COMPREHENSIVE CARE RETIREMENT VILLAGE -DONALD STREET, KARORI, WELLINGTON

AMENDMENTS:

DONALD STREET, KARORI, WELLINGTON

PROPOSED SITE SOLAR STUDIES 0800 22 DECEMBER

BLOCK NO.:	S01	AMENDMENT:	Α
PROJECT NO.:	042	STAGE NO.:	RCT
PDF NAME:	042	- RCT _ S01	A0-S05 _ A
SCALE: 1:1000		DRAWING NO.:	
DDAMING CTATUC.			_

..A0-S05 RCA22



0815 22 DECEMBER



COMPREHENSIVE CARE RETIREMENT VILLAGE -DONALD STREET, KARORI, WELLINGTON

AMENDMENTS:

DONALD STREET, KARORI, WELLINGTON

PROPOSED SITE SOLAR STUDIES 0518 22 DECEMBER

BLOCK NO.:	S01	AMENDMENT:	Α
PROJECT NO.:	042	STAGE NO.:	RCT
PDF NAME:	042	- RCT _ S01	A0-S06 _ A
SCALE: 1:1000		DRAWING NO.:	
DRAWING STATUS:		A 0	000
RCA23		A0-	506



0830 22 DECEMBER



COMPREHENSIVE CARE RETIREMENT VILLAGE -DONALD STREET, KARORI, WELLINGTON

AMENDMENTS:

DONALD STREET, KARORI, WELLINGTON

PROPOSED SITE SOLAR STUDIES 0830 22 DECEMBER

BLOCK NO.:	S01	AMENDMENT:	Α
PROJECT NO.:	042	STAGE NO.:	RCT
PDF NAME:	042	- RCT _ S01 _	A0-S07 _ A
SCALE: 1:1000		DRAWING NO.:	

..A0-S07 RCA24



0845 22 DECEMBER



COMPREHENSIVE CARE RETIREMENT VILLAGE - DONALD STREET, KARORI, WELLINGTON

AMENDMENTS:

A JULY 2020 CT ISSUE

LOCATION:

DONALD STREET, KARORI, WELLINGTON

DRAWING TITI

PROPOSED SITE SOLAR STUDIES 0548 22 DECEMBER

BLOCK NO.:	S01	AMENDMENT:	Α
PROJECT NO.:	042	STAGE NO.:	RCT
PDF NAME:	042	- RCT _ S01 _	A0-S05 _ A
SCALE: 1:1000		DRAWING NO.:	

R DRAWING STATUS: RCA25 ...A0-S08



0900 22 DECEMBER



COMPREHENSIVE CARE RETIREMENT VILLAGE -DONALD STREET, KARORI, WELLINGTON

AMENDMENTS:

DONALD STREET, KARORI, WELLINGTON

PROPOSED SITE SOLAR STUDIES 0900 22 DECEMBER

BLOCK NO.:	S01	AMENDMENT:	Α
PROJECT NO.:	042	STAGE NO.:	RCT
PDF NAME:	042	- RCT _ S01	A0-S09 _ A
SCALE: 1:1000		DRAWING NO.:	
DRAWING STATUS:		4.0	000
RCA26		AU-	S09

EXISTING BUILDING SHADING

PROPOSED BUILDING SHADING

SHADING FROM BUILDINGS BUILT TO RESIDENTIAL BUILDING STANDARDS



0725 11 DECEMBER



COMPREHENSIVE CARE RETIREMENT VILLAGE -DONALD STREET, KARORI, WELLINGTON

AMENDMENTS:

DONALD STREET, KARORI, WELLINGTON

PROPOSED SITE SOLAR STUDIES 0915 22 DECEMBER

BLOCK NO.:	S01	AMENDMENT:	Α
PROJECT NO.:	042	STAGE NO.:	RCT
PDF NAME:	042	- RCT _ S01	A0-S10 _ A
SCALE: 1:1000		DRAWING NO.:	
DRAWING STATUS:		4.0	000
RCA19		AU-	S20



0930 22 DECEMBER



COMPREHENSIVE CARE RETIREMENT VILLAGE -DONALD STREET, KARORI, WELLINGTON

AMENDMENTS:

DONALD STREET, KARORI, WELLINGTON

PROPOSED SITE SOLAR STUDIES 0930 22 DECEMBER

BLOCK NO.:	S01	AMENDMENT:	Α
PROJECT NO.:	042	STAGE NO.:	RCT
PDF NAME:	042	- RCT _ S01	A0-S11 _ A
SCALE: 1:1000		DRAWING NO.:	

DRAWING STATUS:

..A0-S11 RCA28



0945 22 DECEMBER



COMPREHENSIVE CARE RETIREMENT VILLAGE -DONALD STREET, KARORI, WELLINGTON

AMENDMENTS:

DONALD STREET, KARORI, WELLINGTON

PROPOSED SITE SOLAR STUDIES 0945 22 DECEMBER

BLOCK NO.:	S01	AMENDMENT:	Α
PROJECT NO.:	042	STAGE NO.:	RCT
PDF NAME:	042	- RCT _ S01 _	A0-S12 _ A
SCALE: 1:1000		DRAWING NO.:	
DE MANAGE STATUS			

..A0-S12 RCA29

EXISTING BUILDING SHADING

PROPOSED BUILDING SHADING

SHADING FROM BUILDINGS BUILT TO RESIDENTIAL BUILDING STANDARDS



1000 22 DECEMBER



COMPREHENSIVE CARE RETIREMENT VILLAGE -DONALD STREET, KARORI, WELLINGTON

AMENDMENTS:

DONALD STREET, KARORI, WELLINGTON

PROPOSED SITE SOLAR STUDIES 1000 22 DECEMBER

BLOCK NO.:	S01	AMENDMENT:	Α
PROJECT NO.:	042	STAGE NO.:	RCT
PDF NAME:	042	- RCT _ S01	A0-S13 _ A
SCALE: 1:1000		DRAWING NO.:	
DRAWING STATUS:		4.0	040
RCA30		AU-	S13

PROPOSED BUILDING SHADING

RESIDENTIAL BUILDING STANDARDS



1200 22 DECEMBER



COMPREHENSIVE CARE RETIREMENT VILLAGE -DONALD STREET, KARORI, WELLINGTON

AMENDMENTS:

DONALD STREET, KARORI, WELLINGTON

PROPOSED SITE SOLAR STUDIES 1200 22 DECEMBER

BLOCK NO.:	S01	AMENDMENT:	Α
PROJECT NO.:	042	STAGE NO.:	RCT
PDF NAME:	042	- RCT _ S01	A0-S14 _ A
SCALE: 1:1000		DRAWING NO.:	
DRAWING STATUS:		A 0	044
RCA31		A0-	514



1500 22 DECEMBER



COMPREHENSIVE CARE RETIREMENT VILLAGE -DONALD STREET, KARORI, WELLINGTON

AMENDMENTS:

DONALD STREET, KARORI, WELLINGTON

PROPOSED SITE SOLAR STUDIES 1500 22 DECEMBER

BLOCK NO.:	S01	AMENDMENT:	Α
PROJECT NO.:	042	STAGE NO.:	RCT
PDF NAME:	042	- RCT _ S01 _	A0-S15 _ A
SCALE: 1:1000		DRAWING NO.:	

..A0-S15 RCA32



1700 22 DECEMBER



COMPREHENSIVE CARE RETIREMENT VILLAGE -DONALD STREET, KARORI, WELLINGTON

AMENDMENTS:

DONALD STREET, KARORI, WELLINGTON

PROPOSED SITE SOLAR STUDIES 1700 22 DECEMBER

BLOCK NO.:	S01	AMENDMENT:	Α
PROJECT NO.:	042	STAGE NO.:	RCT
PDF NAME:	042	- RCT _ S01	A0-S16 _ A
SCALE: 1:1000		DRAWING NO.:	
DRAWING STATUS:		4.0	040
RCA33		A0-	516

PROPOSED BUILDING SHADING

SHADING FROM BUILDINGS BUILT TO RESIDENTIAL BUILDING STANDARDS



1800 22 DECEMBER



COMPREHENSIVE CARE RETIREMENT VILLAGE -DONALD STREET, KARORI, WELLINGTON

AMENDMENTS:

DONALD STREET, KARORI, WELLINGTON

PROPOSED SITE SOLAR STUDIES 1800 22 DECEMBER

BLOCK NO.:	S01	AMENDMENT:	Α
PROJECT NO.:	042	STAGE NO.:	RCT
PDF NAME:	042	- RCT _ S01	A0-S17 _ A
SCALE: 1:1000		DRAWING NO.:	
DRAWING STATUS:		4.0	047
RCA34		AU	- S17

PROPOSED BUILDING SHADING

SHADING FROM BUILDINGS BUILT TO RESIDENTIAL BUILDING STANDARDS



1815 22 DECEMBER



COMPREHENSIVE CARE RETIREMENT VILLAGE -DONALD STREET, KARORI, WELLINGTON

AMENDMENTS:

DONALD STREET, KARORI, WELLINGTON

PROPOSED SITE SOLAR STUDIES 1518 22 DECEMBER

BLOCK NO.:	S01	AMENDMENT:	Α
PROJECT NO.:	042	STAGE NO.:	RCT
PDF NAME:	042	- RCT _ S01	A0-S15 _ A
SCALE: 1:1000		DRAWING NO.:	
DRAWING STATUS:		4.0	040
RCA35		A0-	518